## **ELDER RANCH** Kings County, California

108.49± Acres





Independence Almonds

Double Line Drip System
Last Chance Water



## **Offices Serving The Central Valley**

**FRESNO** VISALIA 7480 N. Palm Ave. Ste 101 3447 S. Demaree Street Fresno, CA 93711 Visalia, CA 93277 559.432.6200 559.732.7300

BAKERSFIELD 4900 California Ave., #210B Bakersfield, CA 93309 661.334.2777

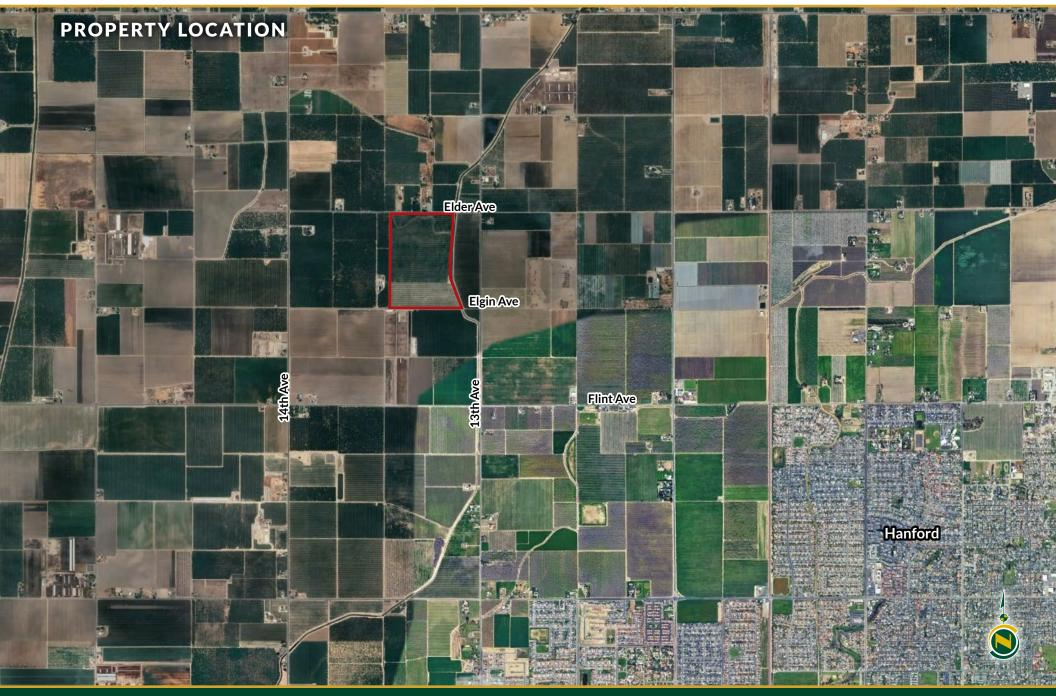
www.pearsonrealty.com

Exclusively Presented by:



### **108.49± Acres** Kings County, CA





All information contained herein is deemed reliable but not guaranteed by seller nor broker and should be independently verified by potential buyers. We assume no liability for errors or omissions.

### **PROPERTY INFORMATION**

### **108.49± Acres** Kings County, CA



#### DESCRIPTION

108.49± acres planted to Independence almonds. 74± acres planted in December, 2016 and 31 acres planted in November, 2019.

#### LOCATION

Located between Elder and Elgin Avenues, west of 13th Avenue, approximately 2± miles northwest of Hanford, CA. Address: 13135 Elder Avenue, Hanford, CA 93230.

#### LEGAL

Kings County APN: 006-050-022 located in a portion of Section 9, T18S, R21E, M.D.B.&M.

#### $\mathsf{PLANTINGS}$

74± acres Independence almonds on Nemaguard rootstock.31±acres Independence almonds on Viking rootstock.22' x 12' spacing.

#### WATER

Kings County Water District distributes surface water through Last Chance Ditch Company's "Main Ditch". Located in Mid-Kings GSA. (1) Ag well drilled in 2013, 520± depth, 16 inch casing. 125 HP, VFD electric motor.

40 HP lift pump.

Double line drip, 4 pod filter station.

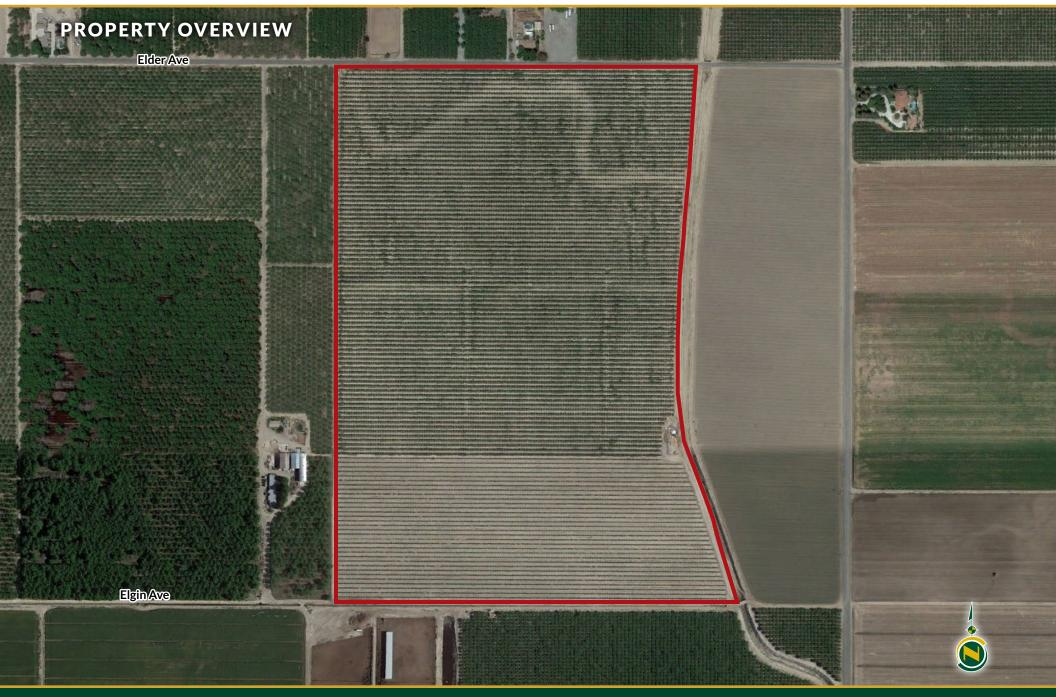
SOILS See soils map included.

#### PRICE/TERMS \$2,386,780 cash at close of escrow.



### **108.49± Acres** Kings County, CA

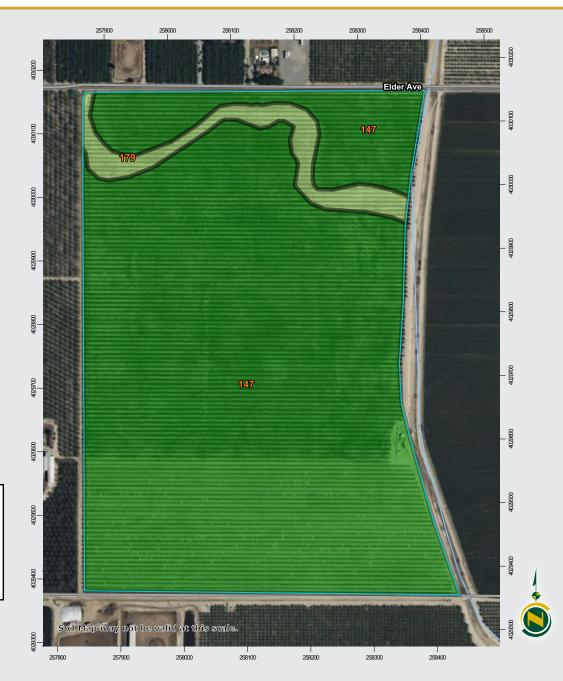




### SOILS MAP

### **108.49± Acres** Kings County, CA



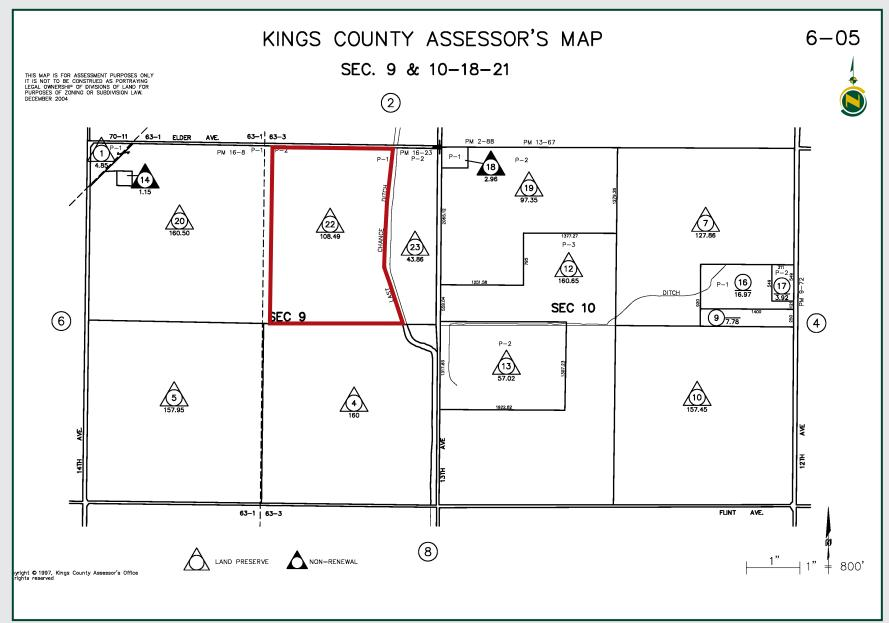


California Revised Storie Index (CA)		
Map unit symbol	Map unit name	Rating
147	Nord fine sandy loam	Grade 1 - Excellent
179	Whitewolf coarse sandy Ioam	Grade 2 - Good

### **108.49± Acres** Kings County, CA



#### PARCEL MAP



**108.49± Acres** Kings County, CA



### **PROPERTY PHOTOS**



#### 108.49± Acres Kings County, CA





### **Offices Serving The Central Valley**

**FRESNO** 7480 N. Palm Ave, Ste 101 Fresno, CA 93711 559.432.6200

VISALIA 3447 S. Demaree Street Visalia, CA 93277 559.732.7300

Mobile App!

BAKERSFIELD 4900 California Ave., #210B Bakersfield, CA 93309 661.334.2777





Water Disclosure: The Sustainable Groundwater Management Act (SGMA) was passed in 2014, requiring groundwater basins to be sustainable by 2040. SGMA requires a Groundwater Sustainability Plan (GSP) by 2020. SGMA may limit the amount of well water that may be pumped from underground aquifers. Buyers and tenants to a real estate transaction should consult with their own water attorney; hydrologist; geologist; civil engineer; or other

environmental professional. Additional information is available at: California Department of Water Resources Sustainable Groundwater Management Act Portal - https://sgma.water.ca.gov/portal/ Telephone Number: (916) 653-5791 Policy on cooperation: All real estate licensees are invited to offer this property to prospective buyers. Do not offer to other agents without prior approval.