
46.10± Acres
Tulare County, California

\$1,660,000 (\$36,009/Acre)



Lindsay-Strathmore Irrigation District

Excellent Citrus Farming Location

Warm Hillside

Mature Plantings



Offices Serving The Central Valley

FRESNO

7480 N. Palm Ave, Ste 101 Fresno, CA 93711 559.432.6200

VISALIA

3447 S. Demaree Street Visalia, CA 93277 559.732.7300

BAKERSFIELD

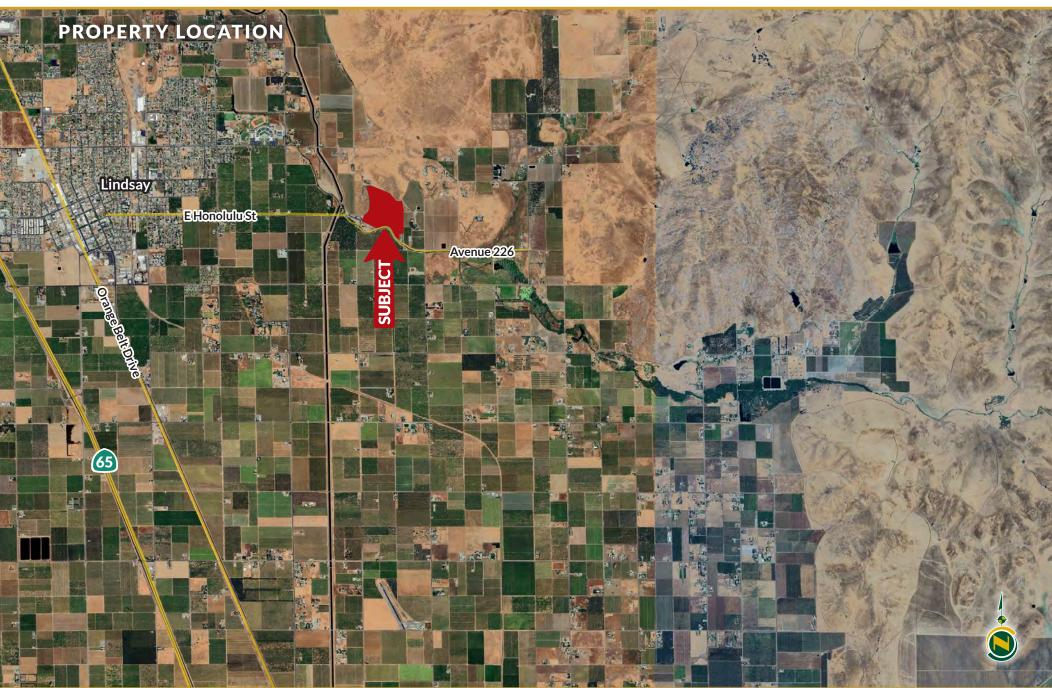
4900 California Ave., #210B Bakersfield , CA 93309 661.334.2777 www.pearsonrealty.com

Exclusively Presented by:



46.10± AcresTulare County, CA







PROPERTY INFORMATION

DESCRIPTION

Available for sale is a hillside citrus ranch planted to lemons, navels and valencias, located in the highly desirable citrus farming area of east Lindsay. The property features mature trees and irrigation water from Lindsay-Strathmore Irrigation District.

LOCATION

The property is located on the north side of Round Valley Drive (Avenue 226) and west of Road 236, east of Lindsay, California.

LEGAL

Tulare County APNs: 210-030-035 and 021.

ZONING

PD-F-M and AF.

PLANTINGS

The property is planted to the following:

- 3.5± acres of Fisher navels planted in 1994.
- 4± acres of lemons planted in 1997.
- 1± acre of lemons grafted in 2009.
- 6.5± acres of lemons grafted in 2002 and 2003.
- 1.5± acres of lemons planted in 2003.
- 6.5± acres of Powell navels planted in 2002 and 2003.
- 4± acres of lemons and Fukumoto navels planted in 2001 and 2002.
- 7± acres of Valencia oranges planted in 2000.
- 7.5± acres of Fukumoto navels planted in 2000 and 2002.

WATER

Irrigation water is provided by Lindsay-Strathmore Irrigation District. There is one small well on the property. The property is partially located in the East Kaweah GSA..

SOILS

Cibo-Rock outcrop complex, 15 to 50 percent slopes. Porterville clay, 2 to 9 percent slopes. Wyman loam, 0 to 2 percent slopes.

PRICE/TERMS

The asking price is \$1,660,000.



46.10± AcresTulare County, CA







SOILS MAP

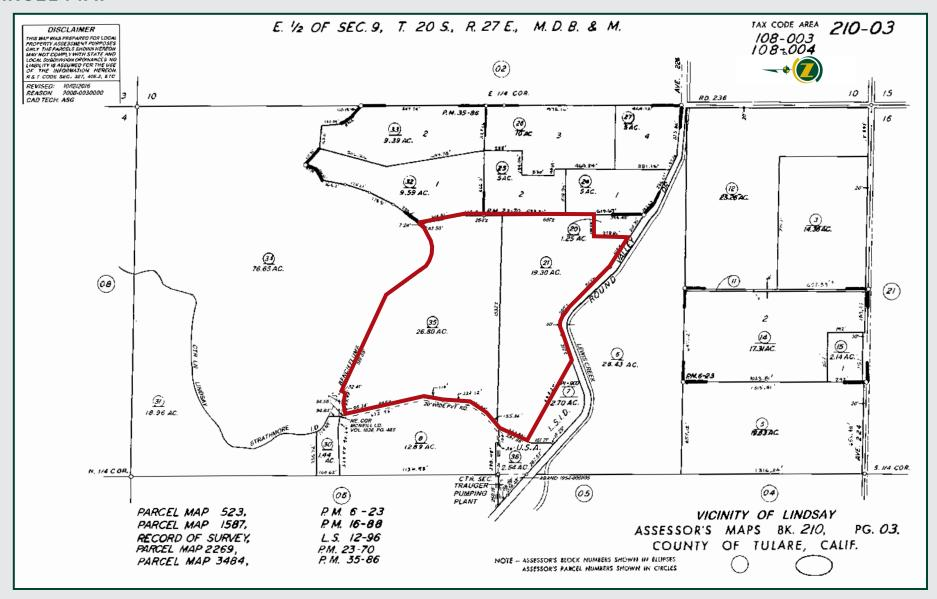


California Revised Storie Index (CA)		
Map unit symbol	Map unit name	Percent AOI
115	Cibo-Rock outcrop complex,	57.7%
	15 to 50 percent slopes	
148	Porterville clay,	46.1%
	2 to 9 percent slopes	
172	Wyman loam, 0 to 2 percent slopes	2.2%

46.10± AcresTulare County, CA



PARCEL MAP





PROPERTY PHOTOS







Offices Serving The Central Valley

FRESNO

7480 N. Palm Ave, Ste 101 Fresno, CA 93711 559.432.6200

VISALIA

3447 S. Demaree Street Visalia, CA 93277 559.732.7300

BAKERSFIELD

4900 California Ave., #210B Bakersfield, CA 93309 661.334.2777





Water Disclosure: The Sustainable

Groundwater Management Act (SGMA) was passed in 2014, requiring groundwater basins to be sustainable by 2040. SGMA requires a Groundwater Sustainability Plan (GSP) by 2020. SGMA may limit the amount of well water that may be pumped from underground aquifers. Buyers and tenants to a real estate transaction should consult with their own water attorney; hydrologist; geologist; civil engineer; or other

environmental professional.

Additional information is available at: California Department of Water Resources Sustainable Groundwater Management Act Portal - https://sgma.water.ca.gov/portal/ Telephone Number: (916) 653-5791

Policy on cooperation: All real estate licensees are invited to offer this property to prospective buyers. Do not offer to other agents without prior approval.



